

Highlights

- Mineralisation intersected inside the current resource envelope demonstrates grade continuity
- Resource remains open to the north, south and down dip
- PGM and by-product assays demonstrate additional value potential
- Results will feed into new resource calculation to be completed in the current quarter
- Significant nickel sulphide intercepts of note include*:

MERC 139	10m @ 2.93% Ni, 0.38% Cu, 0.07% Co (+3E Assays TBA) from 210m and
	6m @ 1.28% Ni, 0.15% Cu, 0.04% Co (+3E Assays TBA) from 247m and
	1m @ 1.34% Ni, 0.15% Cu, 0.04% Co (+3E Assays TBA) from 263m
MERC 143	20m @ 1.43% Ni, 0.19% Cu, 0.07% Co and 1.16g/t 3E1 from 234m
MERC 144	6.92m @ 2.09% Ni, 0.23% Cu, 0.06% Co and 0.65g/t 3E from 277.08 and
	6.89m @ 1.98% Ni, 0.25% Cu, 0.06% Co and 0.5g/t3E from 286.24m
MERC 148	2.69m @ 2.63% Ni, 0.43% Cu, 0.07% Co and 0.48g/t 3E from 341.19m and
	3m @ 1.05%Ni, 0.12% Cu, 0.03% Co and 0.32g/t 3E from 348.44m
MERC 197	1.33m @ 5.07% Ni, 0.66% Cu, 0.11% Co, and 0.64g/t 3E from 424.18m and
	0.98m @ 0.79% Ni, 0.13% Cu, 0.03% Co and 0.38g/t 3E from 428.34m and
	0.5m @ 1.93% Ni 0.11% Cu, 0.06% Co and 0.39g/t 3E from 434.97m

TBA - PGE results remain outstanding

Widgie Nickel Limited (ASX: WIN, "Widgie" or "the Company") is pleased to provide updated assay results from its Reverse Circulation (RC) and diamond (DD) infill and extensional drilling program specific to the Gillett mineralisation. The results pertain to all holes completed as at 25 June 2022 and not previously reported (refer figure 1). Infill drilling continues at Gillett in addition to extensional work with further holes planned between Gillett and the recent Gillett North discovery.

To date at Gillett, Widgie has completed 66 RC drillholes and 21 DD holes for 14,516 metres and 4,771.7 metres respectively. The outcomes from this drilling will now form part of the upcoming resource estimate recalculation targeted to be completed by the end of the quarter.

^{*} All measurements quoted are downhole

¹ 3E = Palladium (Pd) + Platinum (Pt) + Gold (Au) in g/t



Managing Director Steve Norregaard said:

"With Gillett drilling ongoing since the Company's inception these results confirm the magnitude of this resource as well as illustrating the potential for growth. The widespread PGM endowment and by-product credits add to the intrinsic value of the mineralised body. It is very important to note, results to date, show no signs of the resource closing off as we drill deeper. "

"Coupled with the exploration success at Gillett North as previously announced (**) the significance of this ongoing work will shortly come to the fore."

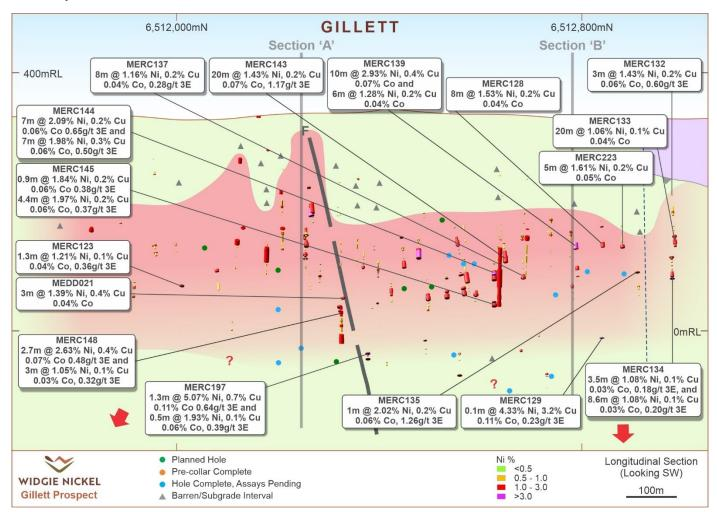


Figure 1 - Gillett long section looking southwest- Significant intercepts

Discussion of Results

The results to date from drilling have met with expectations.

The added benefit of diamond drilling versus RC drilling (which dominated historical drilling on Gillett) has proven beneficial in understanding the mineralising sequence and host rock conditions guiding our exploration effort.

Whilst grade and mineralisation width are the primary objective of drilling, geotechnical assessment of the rock mass as an integral part of the core logging process is an imperative to guide subsequent mine design parameters. In addition, sample preparation has generated a significant quantity of mineralised core, now refrigerated to prevent oxidisation.

^{** 30} May 2022 ASX announcement titled - "Exploration drilling discovers new mineralisation at Gillett North"

08 September 2022



Subsequent metallurgical testing and evaluation, the first such test work carried out on Gillett mineralisation will commence during the forthcoming quarter.

The results for all drilling at Gillett as received by the Company, to date, is provided in Tables 1, 2 and 3 at the rear of this announcement.

Geological Interpretation

The Gillett Mineral Resource is a nickel sulphide deposit hosted within an ultramafic package dipping steeply (75° to 85°) to the south-west. Mineralisation at Gillett occurs over a strike length of more than 850 metres in a talc-carbonate altered ultramafic on or near the basal contact. The Gillett deposit has been structurally modified with the mineralisation sitting on the eastern limb of an anticlinal structure. The basal contact is slightly overturned, has a strike of 325 degrees magnetic and is dipping steeply to the south-west.

The mineralisation styles range from weakly disseminated to very strong matrix sulphide mineralisation. Zones of massive sulphides have been intersected in the basal contact position with grades of up to 8% Ni returned from individual assays.

The nickel sulphide mineralisation is typically heavily disseminated with up to three stacked lenses of sulphides sitting above the basal contact. Generally, the disseminated sulphide runs between 0.6% and 2.0% nickel with the matrix style mineralisation grading up to 3% nickel. Above 3% nickel represents a more massive style of mineralisation. Figures 2 & 3 illustrate the interpreted stacked nature of the lenses of sulphide nickel.

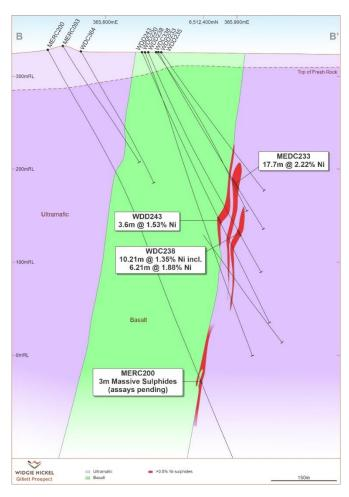


Figure 2 - Gillett cross-section 'A' looking northwest showing MERC200



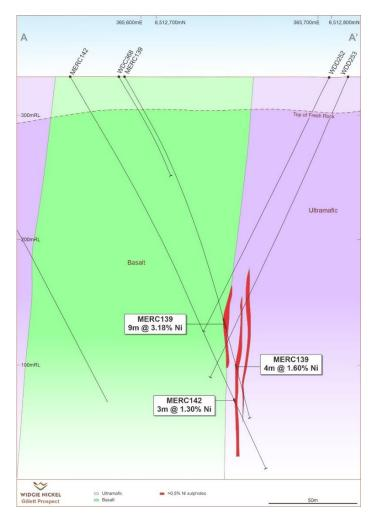


Figure 3 - Gillett cross-section 'B' looking northwest showing MERC139 and MERC142

The drill results received to date combined with the extensive historical dataset further demonstrate the high prospectivity of the Widgie tenure, both at a local scale, with folded repetition of the mineralised basal contact and stacking of mineralisation, continuity of the mineralisation along the basal contact and potential to increase resources and EM targets beyond current Mineral Resources.

The outcome from these drill holes relating to Gillett and those previously announced will be incorporated into the existing drill hole database with a revised resource estimate for Gillett targeted for completion at the end of the month. This will represent an interim outcome with work to continue infilling areas where drill density dictates, reducing uncertainty and importantly expand the resource where opportunities are seen to exist, especially in a northerly direction towards the recently announced Gillett North discovery hole (ASX announcement: 27 June 2022 – *High Grade Nickel Sulphide discovery at Gillett North*) (ref Figure 4), a focal point for ongoing drilling activity.





Figure 4 - DD (left) and RC (right) drill rigs at Gillett, with Widgie 3 open pit in background right

Competent Person Statement

The information in this announcement that relates to exploration results and sampling techniques is based on and fairly represents information and supporting documentation compiled by Mr Don Huntly, who is a full-time employee of Widgie Nickel Limited. Mr Huntly is a Competent Person and a member of the Australian Institute of Geoscientists. Mr Huntly has sufficient experience that is relevant to the style of mineralisation and type of deposit under consideration and to the activity being undertaken to qualify as a Competent Person as defined in the 2012 Edition of the 'Australasian Code for Reporting of Exploration Results, Mineral Resources and Ore Reserves'. Mr Huntly consents to the inclusion in the report of the matters based on his information in the form and context in which it appears.

Approved by: Board of Widgie Nickel Ltd

-ENDS-

For further details please contact

Steve Norregaard Managing Director steve@widgienickel.com.au 0472 621 529 Media Inquiries:

Shane Murphy FTI Consulting shane.murphy@fticonsulting.com 0420 945 291



Table 1: Gillett Significant Intercepts (Cut-off 1% Ni)

Shoot	Hole ID	From	То	Interval	Ni%	Pd g/t	Pt g/t	Au g/t	Cu%	Co%
Gillett	MEDD020	301.67	303.3	1.63	1.04	0.16	0.06	0.02	0.12	0.03
Gillett	MEDD020	370.7	371.7	1	1.01	0.12	0.03	0.03	0.07	0.03
Gillett	MEDD021	316	317	1	2.97		AA		0.28	0.07
Gillett	MEDD022		-	1		AA				
Gillett	MEDD023					AA				
Gillett	MEDD024	411.45	412.58	1.13	1.11	0.38	0.09	0.05	0.48	0.04
Gillett	MEDD024	449.55	450.5	0.95	1.94	0.59	0.4	0.31	0.15	0.03
Gillett North	MEDD031					AA				
Gillett	MERC121	179	180	1	1.08	0.03	0.05	0.01	0.12	0.03
Gillett	MERC122		I.	ı		NSA		I		
Gillett	MERC123	311.98	312.63	0.65	1.88	0.3	0.15	0.15	0.18	0.05
Gillett	MERC124		I.	ı		NSA		I		
Gillett	MERC125					NSA				
Gillett	MERC126	254	258	4	1.74	A	A		0.21	0.07
Gillett	MERC127	297	300	3	1.18	0.2	0.11	0.03	0.12	0.03
Gillett	MERC127	314	316	2	1.16	0.12	0.09	0.04	0.1	0.03
Gillett	MERC128	209	216	7	1.66	A		0.00	0.2	0.04
Gillett	MERC129	360.87	361	0.13	4.33	0.16	0.01	0.01	3.2	0.11
Gillett	MERC130	184	185	1	1.38	0.18	0.1	0.04	0.15	0.04
Gillett	MERC131					NSA				
Gillett	MERC132	137	139	2	1.69	0.5	0.2	0.07	0.24	0.08
Gillett	MERC132	164	167	3	1.03	0.14	0.07	0.01	0.1	0.03
Gillett	MERC133	207	209	2	1.82	A			0.17	0.05
Gillett	MERC133	215	221	6	1.55	A			0.19	0.04
Gillett	MERC134	244.08	244.75	0.67	3.44	0.32	0.12	0.03	0.13	0.07
Gillett	MERC134	274.1	278.2	4.1	1.43	0.15	0.07	0.01	0.14	0.04
Gillett	MERC134	281.61	281.9	0.29	3.16	0.41	0.12	0.13	0.25	0.11
Gillett	MERC135	266	267	1	2.02	0.99	0.24	0.03	0.22	0.06
Gillett	MERC135	290	291	1	1.15	0.17	0.08	0.05	0.13	0.04
Gillett	MERC136					NSA				
Gillett	MERC137	278	281	3	1.97	0.29	0.11	0.08	0.27	0.07
Gillett	MERC138					AA				
Gillett	MERC139	210	220	10	2.93		AA		0.38	0.07
Gillett	MERC139	247	253	6	1.28		AA		0.15	0.04
Gillett	MERC139	263	264	1	1.34		AA		0.15	0.04
Gillett	MERC140		-	1		AA				
Gillett	MERC141					AA				
Gillett	MERC142	290.75	293.75	3	1.3	0.21	0.1	0.06	0.17	0.04
Gillett	MERC143	242.4	253	10.6	2.15	1.89	0.16	0.05	0.3	0.1
Gillett	MERC144	280	284	4	3.1	0.42	0.23	0.36	0.34	0.09
Gillett	MERC144	287.24	293.13	5.89	2.16	0.29	0.12	0.12	0.28	0.07
Gillett	MERC145	330.45	331.34	0.89	1.84	0.23	0.12	0.03	0.23	0.06
Gillett	MERC145	334.01	338.42	4.41	1.97	0.26	0.1	0.03	0.16	0.06
Gillett	MERC146					NSA				
Gillett	MERC147					NSA				
Gillett	MERC148	341.19	343.88	2.69	2.63	0.11	0.27	0.10	0.43	0.07
Gillett	MERC148	349.44	350.44	1	1.29	0.25	0.1	0.04	0.14	0.04
Gillett	MERC149			<u> </u>		NSA	<u> </u>			
Gillett	MERC150	227	228	1	1.08	0.11	0.05	0.04	0.11	0.03
Gillett	MERC183	AA								
Gillett	MERC184	NSA								
Gillett	MERC185	NSA								
			NSA NSA							
Gillett	MERC186				1	NSA				

08 September 2022



Shoot	Hole ID	From	To	Interval	Ni%	Pd g/t	Pt g/t	Au g/t	Cu%	Co%
Gillett	MERC188				1	NSA				
Gillett	MERC189					AA				
Gillett	MERC190					AA				
Gillett	MERC191				1	NSA				
Gillett	MERC192				1	NSA				
Gillett	MERC193					AA				
Gillett	MERC194					AA				
Gillett	MERC195				1	NSA				
Gillett	MERC196				1	NSA				
Gillett	MERC197	424.18	425.51	1.33	5.07	0.14	0.27	0.23	0.66	0.11
Gillett	MERC197	434.87	435.37	0.5	1.93	0.23	0.12	0.04	0.11	0.06
Gillett	MERC198				1	NSA				
Gillett	MERC199				1	NSA				
Gillett	MERC200					AA				
Gillett	MERC201				1	NSA				
Gillett	MERC210				1	NSA				
Gillett North	MERC223	216	220	4	1.81	0.23	0.12	0.09	0.27	0.06
Gillett North	MERC224				1	NSA				
Gillett North	MERC225	168	179	11	1.27		AA		0.17	0.04
Gillett North	MERC225	200	212	12	3.4	0.59	0.44	0.42	0.45	0.13
Gillett North	MERC225	246	264	18	4.69	0.98	0.26	0.11	0.59	0.18
Gillett North	MERC225	277	279	2	1.26	0.14	0.09	0.06	0.11	0.03
Gillett North	MERC225	281	285	4	1.09		AA		0.1	0.03
Gillett North	MERC225	305	306	1	1.05		AA		0.08	0.03
Gillett North	MERC225	343	344	1	1.08		AA		0.09	0.03
Gillett North	MERC226					AA				
Gillett North	MERC227				1	NSA				
Gillett North	MERC228	160	164	4	1.24		AA		0.14	0.04
Gillett North	MERC229				1	NSA				
Gillett North	MERC230		NSA							
Gillett North	MERC231		AA							
Gillett North	MERC232	175	187	12	2.21	0.28	0.13	0.03	0.29	0.06
Gillett North	MERC232	196	196 198 2 2.02 0.32 0.17 0.06 0.39 0						0.05	
Gillett North	MERC232	214 215 1 1.19 0.16 0.09 0.04 0.17 0.03							0.03	
Gillett North	MERC233	NSA								
Gillett North	MERC234		NSA							
Gillett North	MERC235				1	NSA				

Significant intercepts above 1% Ni, includes a maximum of 2m internal dilution Ni assay used four acid digest and with ICP/OES finish AA = Awaiting assays

Table 2: Gillett Significant Intercepts (Cut-off 0.5% Ni)

Shoot	Hole ID	From	То	Interval	Ni%	Pd g/t	Pt g/t	Au g/t	Cu%	Co%
Gillett	MEDD020	284.5	290.5	6	0.62	0.07	0.04	0.02	0.06	0.02
Gillett	MEDD020	293.5	294.5	1	0.51	0.07	0.04	0.01	0.06	0.02
Gillett	MEDD020	295.5	296.5	1	0.52	0.06	0.04	0.01	0.05	0.02
Gillett	MEDD020	301.67	303.73	2.06	0.96	0.14	0.07	0.02	0.11	0.03
Gillett	MEDD020	306.08	307.1	1.02	0.8	0.12	0.05	0.02	0.08	0.03
Gillett	MEDD020	310.1	311.2	1.1	0.5	0.09	0.04	0.01	0.04	0.02
Gillett	MEDD020	316.3	317.3	1	0.73	0.10	0.05	0.02	0.08	0.03
Gillett	MEDD020	370.7	371.7	1	1.01	0.12	0.03	0.03	0.07	0.03
Gillett	MEDD021	316	319	3	1.39		AA		0.41	0.04
Gillett	MEDD022					AA				
Gillett	MEDD023		AA							
Gillett	MEDD024	411.45	414.3	2.85	0.79	0.24	0.13	0.04	0.26	0.03
Gillett	MEDD024	423	424	1	0.51	0.07	0.03	0.00	0.04	0.02





Shoot	Hole ID	From	То	Interval	Ni%	Pd g/t	Pt g/t	Au g/t	Cu%	Co%
Gillett	MEDD024	449.55	450.5	0.95	1.94	0.59	0.40	0.31	0.15	0.03
Gillett North	MEDD024	449.00	430.3	0.93	1.54	AA	0.40	0.51	0.13	0.03
Gillett	MERC121	178	180	2	0.94	0.02	0.02	0.01	0.15	0.03
Gillett	MERC121	170	100		0.54	NSA	0.02	0.01	0.13	0.00
Gillett	MERC123	311.98	313.3	1.32	1.21	0.19	0.09	0.08	0.12	0.04
Gillett	MERC124	311.90	313.3	1.52	1.21	NSA	0.09	0.00	0.12	0.04
Gillett	MERC124	365	366	1	0.52	0.09	0.04	0.02	0.06	0.02
Gillett	MERC125	378.84	381	2.16	0.32	0.09	0.04	0.02	0.09	0.02
Gillett	MERC126	254	258	4	1.74	0.13	AA	0.02	0.09	0.03
Gillett	MERC126	276	288	12	0.72		AA		0.21	0.07
Gillett	MERC120	289	290	1	0.72	0.03	0.05	0.02	0.09	0.03
Gillett	MERC127	294	301	7	0.77	0.03	0.03	0.02	0.13	0.02
Gillett	MERC127	308	309	1	0.55	0.05	0.02	0.03	0.05	0.02
Gillett	MERC127	312	316	4	0.9	0.03	0.02	0.01	0.03	0.02
Gillett	MERC128	209	217	8	1.53	0.19	AA	0.00	0.08	0.03
Gillett	MERC129	360.87	361	0.13	4.33	0.16	0.01	0.01	3.2	0.04
Gillett	MERC130	174	175	1	0.62	0.10	0.04	0.01	0.06	0.11
Gillett	MERC130	184	185	1	1.38	0.08	0.04	0.03	0.00	0.02
Gillett	MERC130	104	100		1.50	NSA	0.10	0.04	0.10	0.04
Gillett	MERC131	136	139	3	1.43	0.37	0.17	0.06	0.21	0.06
Gillett	MERC132	155	171	16	0.67	0.37	0.17	0.00	0.21	0.00
Gillett	MERC133	189	191	2	0.57	0.00	AA	0.01	0.11	0.02
Gillett	MERC133	197	198	1	0.52		AA		0.05	0.02
Gillett	MERC133	206	226	20	1.06		AA		0.13	0.02
Gillett	MERC134	244.08	247.58	3.5	1.08	0.10	0.05	0.03	0.09	0.03
Gillett	MERC134	250.62	253.52	2.9	0.61	0.06	0.04	0.04	0.08	0.02
Gillett	MERC134	258.45	259.4	0.95	0.72	0.11	0.05	0.03	0.07	0.02
Gillett	MERC134	264.64	266.64	2	0.61	0.09	0.04	0.02	0.06	0.02
Gillett	MERC134	269.64	278.2	8.56	1.08	0.13	0.06	0.01	0.11	0.03
Gillett	MERC134	281.61	281.9	0.29	3.16	0.41	0.12	0.13	0.25	0.11
Gillett	MERC134	287.55	287.85	0.3	0.57	0.07	0.05	0.00	0.04	0.02
Gillett	MERC135	266	267	1	2.02	0.99	0.24	0.03	0.22	0.06
Gillett	MERC135	287	295	8	0.65	0.10	0.05	0.02	0.07	0.02
Gillett	MERC135	304	306	2	0.54	0.05	0.03	0.01	0.05	0.02
Gillett	MERC136	392.9	396.02	3.12	0.63	0.08	0.04	0.02	0.06	0.02
Gillett	MERC137	250	255	5	0.56	0.07	0.04	0.04	0.06	0.02
Gillett	MERC137	263	264	1	0.52	0.07	0.03	0.02	0.05	0.02
Gillett	MERC137	274	282	8	1.16	0.16	0.07	0.05	0.15	0.04
Gillett	MERC138					NSA				
Gillett	MERC139	210	220	10	2.93		AA		0.38	0.07
Gillett	MERC139	247	253	6	1.28		AA		0.15	0.04
Gillett	MERC139	263	264	1	1.34		AA		0.15	0.04
Gillett	MERC139	269	270	1	0.55		AA		0.06	0.02
Gillett	MERC140					NSA				
Gillett	MERC141					NSA			_	
Gillett	MERC142	287.4	288.4	1	0.6	0.09	0.04	0.02	0.07	0.02
Gillett	MERC142	290.75	295.42	4.67	1.03	0.17	0.08	0.05	0.13	0.04
Gillett	MERC142	303.12	303.46	0.34	0.62	0.11	0.06	0.06	0.06	0.02
Gillett	MERC142	313.72	314.15	0.43	0.62	0.20	0.07	0.03	0.32	0.06
Gillett	MERC143	220.8	221.03	0.23	0.98	0.08	-0.01	0.07	0.09	0.09
Gillett	MERC143	222	229	7	0.57	0.07	0.06	0.03	0.06	0.02
Gillett	MERC143	234	254	20	1.43	1.03	0.11	0.03	0.19	0.07
Gillett	MERC144	263.7	264	0.3	0.72	0.10	-0.01	0.05	0.09	0.05
Gillett	MERC144	265	265.85	0.85	0.55	0.06	0.04	0.02	0.07	0.02
Gillett	MERC144	277.08	284	6.92	2.09	0.28	0.15	0.22	0.23	0.06
Gillett	MERC144	286.24	293.13	6.89	1.98	0.27	0.12	0.11	0.25	0.06
Gillett	MERC145	330.45	331.34	0.89	1.84	0.23	0.12	0.03	0.23	0.06
Gillett	MERC145	334.01	338.42	4.41	1.97	0.26	0.11	0.03	0.16	0.06





Shoot	Hole ID	From	То	Interval	Ni%	Pd g/t	Pt g/t	Au g/t	Cu%	Co%
Gillett	MERC146	FIUIII	10	iiiteivai	INI /0	NSA	Pt g/t	Au g/t	Cu/ ₀	C0 %
Gillett	MERC147					NSA				
Gillett	MERC147	341.19	343.88	2.69	2.63	0.11	0.27	0.10	0.43	0.07
Gillett	MERC148	348.44	351.44	3	1.05	0.11	0.27	0.10	0.43	0.07
Gillett	MERC146	340.44	331.44	3	1.05	0.20	NS		0.12	0.03
		007	000		0.07	0.10			0.00	0.00
Gillett	MERC150	227	230	3	0.87	0.10	0.04	0.03	0.09	0.03
Gillett	MERC150	239	240	1	0.51	0.04	0.02	-0.01	0.02	0.02
Gillett	MERC183					AA				
Gillett	MERC184					NSA				
Gillett	MERC185					NSA				
Gillett	MERC186					NSA				
Gillett	MERC187					NSA				
Gillett	MERC188					NSA				
Gillett	MERC189					NSA				
Gillett	MERC190			I		AA				T
Gillett	MERC191	193	200	7	0.51		AA		0.04	0.02
Gillett	MERC191	217	220	3	0.66	L	AA		0.06	0.03
Gillett	MERC192					NSA				
Gillett	MERC193					AA				
Gillett	MERC194					AA				
Gillett	MERC195			Т	1 -	NSA	T .	1 .	1 .	т.
Gillett	MERC196	427	428	1	0.62	0.07	0.06	0.02	0.06	0.02
Gillett	MERC196	429.76	433	3.24	0.57	0.07	0.05	0.01	0.07	0.02
Gillett	MERC197	424.18	425.51	1.33	5.07	0.14	0.27	0.23	0.66	0.11
Gillett	MERC197	428.34	429.32	0.98	0.79	0.16	0.05	0.17	0.13	0.03
Gillett	MERC197	434.87	435.37	0.5	1.93	0.23	0.12	0.04	0.11	0.06
Gillett	MERC198					NSA				
Gillett	MERC199					NSA				
Gillett	MERC200					AA				
Gillett	MERC201					NSA				
Gillett	MERC210					NSA				
Gillett North	MERC223	183	184	1	0.55	0.13	0.05	0.03	0.15	0.03
Gillett North	MERC223	202	210	8	0.58	0.07	0.04	0.05	0.05	0.02
Gillett North	MERC223	215	220	5	1.61	0.20	0.11	0.07	0.23	0.05
Gillett North	MERC223					NSA				
Gillett North	MERC225	155	156	1	0.56		AA		0.09	0.03
Gillett North	MERC225	168	180	12	1.22		AA		0.17	0.04
Gillett North	MERC225	198	212	14	3.03	0.52	0.39	0.37	0.4	0.12
Gillett North	MERC225	216	217	1	0.54	0.06	0.04	0.11	0.13	0.02
Gillett North	MERC225	223	224	1	0.6	0.01	0.03	0.71	0.1	0.02
Gillett North	MERC225	231	232	1	0.7	0.01	0.00	0.06	0.15	0.02
Gillett North	MERC225	240	241	1	0.53	0.01	0.00	0.04	0.17	0.02
Gillett North	MERC225	246	264	18	4.69	0.98	0.26	0.11	0.59	0.18
Gillett North	MERC225	270	272	2	0.67	0.11	0.06	0.04	0.08	0.02
Gillett North	MERC225	275	279	4	0.93	0.12	0.07	0.05	0.09	0.03
Gillett North	MERC225	280	285	5	1.07		AA		0.1	0.03
Gillett North	MERC225	291	293	2	0.64		AA		0.05	0.03
Gillett North	MERC225	297	302	5	0.62		AA		0.05	0.02
Gillett North	MERC225	305	306	1	1.05		AA		0.08	0.03
Gillett North	MERC225	309	310	1	0.87					
Gillett North	MERC225	322	323	1	0.81					
Gillett North	MERC225	331	332	1	0.73		AA		0.07	0.03
Gillett North	MERC225							0.03		
Gillett North	MERC226	AA								
Gillett North	MERC227					NSA				
Gillett North	MERC228	160	168	8	1	1,0,1	AA		0.11	0.03
Gillett North	MERC228	208	212	4	0.51		AA		0.11	0.03
Gillett North	MERC228	240	244	4	0.51		AA		0.04	0.02
Juich Morti	IVILINGZZO	∠+0	Z44	 4	0.51		АА		0.04	0.02

08 September 2022



Shoot	Hole ID	From	То	Interval	Ni%	Pd g/t	Pt g/t	Au g/t	Cu%	Co%
Gillett North	MERC229					NSA				
Gillett North	MERC230	280	280 284 4 0.53 AA					0.06	0.02	
Gillett North	MERC230	287	287 290 3 0.64 AA 0.08 0.						0.02	
Gillett North	MERC231					AA				
Gillett North	MERC232	153	156	3	0.51	0.07	0.03	0.00	0.05	0.02
Gillett North	MERC232	165	190	25	1.42	0.18	0.08	0.02	0.19	0.04
Gillett North	MERC232	195	198	3	1.55	0.24	0.12	0.04	0.28	0.04
Gillett North	MERC232	213	216	3	0.86	0.11	0.07	0.03	0.12	0.03
Gillett North	MERC233					NSA				
Gillett North	MERC234	•	NSA							
Gillett North	MERC235	NSA								

Significant intercepts above 1% Ni, includes a maximum of 2m internal dilution Ni assay used four acid digest and with ICP/OES finish AA = Awaiting assays

Table 3: Collar details for drilling completed at Gillett to date (M15/94)

HoleID	Prospect	DrillType	Depth	Easting	Northing	RL	Dip	Azi	Status
MEDD020	Gillett	RC/DD	461.10	365684.19	6512389.93	332.73	-58	49	Completed DD
MEDD021	Gillett	RC	360.00	365745.61	6512350.56	329.33	-60	47	Completed RC
MEDD022	Gillett	RC/DD	423.70	365787.23	6512269.21	328.69	-60	47	Completed DD
MEDD023	Gillett	RC/DD	497.30	365753.60	6512238.11	331.28	-60	48	Completed DD
MEDD024	Gillett	RC/DD	450.50	365600.14	6512477.15	332.69	-62	49	Completed DD
MEDD031	Gillett North	RC	300.00	365099.84	6512977.82	328.90	-60	49	Completed DD
MERC121	Gillett	RC	208.00	366009.85	6512122.12	327.74	-60	46	Completed RC
MERC122	Gillett	RC	40.00	365966.42	6512086.79	328.16	-60	51	Pre-collar
MERC123	Gillett	RC/DD	372.70	365849.26	6512155.67	327.84	-60	57	Completed DD
MERC124	Gillett	RC	100.00	365825.35	6512193.62	327.95	-60	52	Pre-collar
MERC125	Gillett	RC/DD	473.70	365796.78	6512188.79	329.22	-59	46	Completed DD
MERC126	Gillett	RC	300.00	365895.17	6512218.35	326.79	-60	51	Pre-collar
MERC127	Gillett	RC/DD	366.80	365912.75	6512104.98	327.78	-60	55	Completed DD
MERC128	Gillett	RC	342.00	365554.21	6512716.43	328.47	-61	51	Pre-collar
MERC129	Gillett	RC/DD	432.70	365521.29	6512688.65	328.55	-60	51	Completed DD
MERC130	Gillett	RC	220.00	365574.10	6512731.20	328.15	-60	48	Completed RC
MERC131	Gillett	RC	190.00	365532.86	6512771.18	325.97	-60	48	Completed RC
MERC132	Gillett	RC	240.00	365492.96	6512812.70	324.77	-60	48	Completed RC
MERC133	Gillett	RC	280.00	365474.85	6512792.98	325.33	-60	48	Completed RC
MERC134	Gillett	RC/DD	351.60	365446.59	6512776.15	325.83	-60	51	Completed DD
MERC135	Gillett	RC/DD	375.80	365489.31	6512730.26	327.02	-60	51	Completed DD
MERC136	Gillett	RC/DD	423.50	365525.53	6512570.34	332.26	-60	51	Completed DD
MERC137	Gillett	RC/DD	336.80	365601.45	6512603.84	331.95	-60	50	Completed DD
MERC138	Gillett	RC/DD	354.80	365546.21	6512686.01	329.64	-60	50	Completed DD
MERC139	Gillett	RC	294.00	365582.98	6512689.15	330.40	-57	50	Completed RC
MERC140	Gillett	RC/DD	349.07	365534.91	6512745.20	326.93	-60	50	Completed DD
MERC141	Gillett	RC/DD	420.80	365567.17	6512620.31	332.10	-60	50	Completed DD
MERC142	Gillett	RC/DD	353.10	365555.66	6512655.63	331.09	-62	50	Completed DD
MERC143	Gillett	RC/DD	324.60	365637.67	6512585.55	330.19	-60	50	Completed DD
MERC144	Gillett	RC/DD	381.90	365609.62	6512560.21	331.21	-60	50	Completed DD
MERC145	Gillett	RC/DD	430.90	365589.10	6512534.30	332.10	-60	50	Completed DD
MERC146	Gillett	RC	198.00	365680.62	6512463.41	333.79	-60	50	Pre-collar
MERC147	Gillett	RC	220.00	365666.16	6512417.71	333.78	-60	50	Pre-collar
MERC148	Gillett	RC/DD	420.80	365720.28	6512331.89	330.19	-60	50	Completed DD

08 September 2022



HoleID	Prospect	DrillType	Depth	Easting	Northing	RL	Dip	Azi	Status
MERC149	Gillett	RC	184.00	365804.34	6512276.69	327.28	-60	51	Pre-collar
MERC150	Gillett	RC	254.00	365945.30	6512149.07	326.64	-58	45	Completed RC
MERC183	Gillett	RC/DD	339.80	365674.81	6512564.75	332.74	-60	50	Completed DD
MERC184	Gillett	RC	172.00	365647.33	6512543.00	331.23	-60	50	Pre-collar
MERC185	Gillett	RC	220.00	365586.93	6512487.93	332.75	-60	50	Pre-collar
MERC186	Gillett	RC	65.00	365606.60	6512450.40	333.07	-63	50	Pre-collar
MERC187	Gillett	RC/DD	432.70	365603.28	6512447.70	333.24	-60	50	Completed DD
MERC188	Gillett	RC	230.00	365552.61	6512448.12	334.09	-60	48	Pre-collar
MERC189	Gillett	RC/DD	559.80	365511.77	6512499.43	334.36	-60	49	Completed DD
MERC190	Gillett	RC/DD	540.80	365475.77	6512573.85	332.58	-60	52	Completed DD
MERC191	Gillett	RC	252.00	365708.87	6512551.91	337.14	-60	50	Pre-collar
MERC192	Gillett	RC	138.00	365718.93	6512520.29	339.26	-60	50	Pre-collar
MERC193	Gillett	RC	180.00	365695.57	6512502.51	336.05	-60	50	Pre-collar
MERC194	Gillett	RC/DD	380.60	365670.10	6512495.56	333.90	-60	50	Completed DD
MERC195	Gillett	RC	157.00	365685.97	6512441.70	333.21	-60	50	Pre-collar
MERC196	Gillett	RC/DD	462.80	365652.92	6512377.69	332.59	-60	50	Completed DD
MERC197	Gillett	RC/DD	477.60	365655.22	6512328.36	331.08	-60	50	Completed DD
MERC198	Gillett	RC	220.00	365692.92	6512308.08	328.95	-60	50	Pre-collar
MERC199	Gillett	RC	220.00	365664.77	6512288.77	331.31	-60	50	Pre-collar
MERC200	Gillett	RC/DD	486.80	365747.34	6512289.46	328.35	-60	50	Completed DD
MERC201	Gillett	RC	220.00	365728.80	6512422.46	331.51	-60	50	Pre-collar
MERC210	Gillett	RC	170.00	365974.19	6512217.32	325.71	-60	46	Pre-collar
MERC223	Gillett North	RC	258.00	365540.02	6512748.04	326.90	-60	49	Completed RC
MERC224	Gillett North	RC	141.00	365918.59	6512220.57	327.17	-60	49	Completed RC
MERC225	Gillett North	RC	354.00	365380.60	6513144.13	319.27	-60	232	Completed RC
MERC226	Gillett North	RC	360.00	365293.07	6513198.04	321.52	-60	49	Completed RC
MERC227	Gillett North	RC	342.00	365231.64	6512807.95	329.68	-60	49	Completed RC
MERC228	Gillett North	RC	396.00	365250.37	6513020.24	323.34	-60	49	Completed RC
MERC229	Gillett North	RC	282.00	365168.53	6512890.30	329.59	-60	49	Completed RC
MERC230	Gillett North	RC	348.00	365117.11	6513041.51	326.92	-60	49	Completed RC
MERC231	Gillett North	RC/DD	477.80	365190.94	6512953.84	326.90	-60	52	Completed DD
MERC232	Gillett North	RC	348.00	365554.77	6512996.61	321.03	-60	231	Completed RC
MERC233	Gillett North	RC	348.00	365456.94	6513052.85	320.66	-60	230	Completed RC
MERC234	Gillett North	RC	254.00	365352.68	6512796.56	327.13	-60	49	Completed RC
MERC235	Gillett North	RC	228.00	365268.80	6512886.69	327.37	-60	49	Completed RC

Co-ordinates and azimuths in MGA (GDA94) Zone 51

08 September 2022



Table 1 information in accordance with JORC 2012: Mount Edwards Nickel Exploration

Section 1 Sampling Techniques and Data

(Criteria in this section apply to all succeeding sections.)

	Section 1 Sampling T	- Cominques and Bata
Criteria	JORC Code Explanation	Commentary
Sampling techniques	Nature and quality of sampling (e.g. cut channels, random chips, or specific specialised industry standard measurement tools appropriate to the minerals under investigation, such as down hole gamma sondes, or handheld XRF instruments, etc). These examples should not be taken as limiting the broad meaning of sampling	All new data collected from the Mt Edwards Project discussed in this report is in relation to an ongoing reverse circulation (RC) and diamond drilling (DD) and sampling program which commenced in November 2021. Samples have been acquired at one metre intervals from a chute beneath a cyclone on the RC drill rig. Sample size was then reduced through a cone sample splitter. Two identical sub-samples have been
	Include reference to measures taken to ensure sample representivity and the appropriate calibration of any measurement tools or systems used.	captured in pre-numbered calico bags, with typical masses ranging between 2 and 3.5kg. Care was taken to ensure that both original subsamples and duplicate sub-samples have been collected representatively, and therefore are of equal quantities. The remainder of the sample (the reject) has been retained in green mining bags.
		Samples assessed as prospective for nickel mineralisation have been assayed at single metre sample intervals, while zones where the geology is considered less prospective have been assayed at nominal 4 metre length composite samples.
	Aspects of the determination of mineralisation that are Material to the Public Report. In cases where	A mineralised sample is defined as that which when tested in a laboratory would be expected to have an assay returned above 3,000ppm (0.3%) nickel.
	'industry standard' work has been done this would be relatively simple (e.g. 'reverse circulation drilling was used to obtain 1 m samples from which 3 kg was pulverised to produce a 30 g charge for fire assay'). In other cases more explanation may be required,	Composite samples have been prepared by the geologist at the drill site through spear sampling. A sampling spear was used to collect representative samples from 4 consecutive green mining bags and have been collected into a pre-numbered calico bag. A typical composite sample weights between 2 and 3.5kg.
	such as where there is coarse gold that has inherent sampling problems. Unusual commodities or mineralisation types (e.g. submarine nodules) may warrant disclosure of detailed information.	DD samples of NQ2 size half core have been acquired according to logged lithological and mineralisation boundaries at lengths between 0.3 metres to 1.3 metres.
		No other measurement tools related to sampling have been used in the holes for sampling other than directional/orientation survey tools.
		Base metal, multi-element analysis was completed using a 4-acid digest with ICP-OES finish for 33 elements.
	Drill type (e.g. core, reverse circulation, open- hole	Forty-nine RC drillholes have been completed, including 45 pre-collars and four drillholes completed as RC. Fourteen DD tails have been completed on the RC pre-collars. RC pre-collars have been drilled to a depth of between 40 and 220 metres. DD tails vary between 80 and 320 metres.
Drilling Techniques	hammer, rotary air blast, auger, Bangka, sonic, etc) and details (e.g. core diameter, triple or standard tube, depth of diamond tails, face-sampling bit or other type, whether core is oriented and if so, by what method, etc).	The RC rig is a KWL350 with a face sampling auxiliary compressor and booster. Drill rods are 6 metres long and drill bit diameter is 143mm, and hence so is the size of drillhole diameter. Holes have been drilled at a nominal dip angle of -60° with varying azimuth angles to orthogonally intercept the interpreted favourable geological contact zones.
		The DD rig is an Austex 1550 drilling NQ2 with standard tube. Core is oriented using Reflex ACT III tool.



	Section 1 Sampling T	echniques and Data
Drill Sample Recovery	Method of recording and assessing core and chip sample recoveries and results assessed. Measures taken to maximise sample recovery and ensure representative nature of the samples. Whether a relationship exists between sample recovery and grade and whether sample bias may have occurred due to preferential loss/gain of fine/coarse material.	The sample recovery is logged by a geologist during drilling, and recoveries have been considered acceptable. Minor sample loss was recognised while sampling the first metre of some drillholes due to very fine grain size of the surface and near-surface material. No relationship between sample recovery and grade has been recognised.
Logging	Whether core and chip samples have been geologically and geotechnically logged to a level of detail to support appropriate Mineral Resource estimation, mining studies and metallurgical studies. Whether logging is qualitative or quantitative in nature. Core (or costean, channel, etc) photography. The total length and percentage of the relevant intersections logged.	All RC drillholes have been geologically logged for lithology, weathering, alteration and mineralogy. All samples have been logged in the field at the time of drilling and sampling (both quantitatively and qualitatively where viable), with spoil material and sieved rock chips assessed. All DD holes have been geologically logged (both quantitatively and qualitatively) for lithology, weathering, alteration and mineralogy and sampled following drilling. The total length of RC drilling during this campaign is 8,217 metres, with a total of 2599.9 metres of DD completed. All drilling has been logged. Geochemical analysis of each hole has been correlated back to logged geology for validation.
Sub-sampling techniques and sample preparation	If core, whether cut or sawn and whether quarter, half or all core taken.	The sample preparation technique carried out in the field is considered industry best standard practice and was completed by the geologist. RC: Samples collected at 1 metre intervals from a cyclone-mounted
	If non-core, whether riffled, tube sampled, rotary split, etc and whether sampled wet or dry.	cone splitter to yield a 2 to 3 kg sub-samples. Composite Samples: Equal amounts of material have been taken by scoop or spear from individual reject bags in sequences of 4 representing 4 metres of drilled material and placed into a prenumbered calico bag.
	For all sample types, the nature, quality and appropriateness of the sample preparation technique.	If there was insufficient sample for a 600g scoop the smallest individual sample is exhausted and the other 3 samples that make up the composite are collected to match the size of the smallest sample. The 2 to 3 kg composite sample was then sent to the lab for sample preparation and analysis. DD: Samples of NQ2 size core at lengths between 0.3 metres to 1.3 metres have been cut with an Almonte core saw and half core submitted for analysis. Individual samples have been weighed as received and then dried in a gas oven for up to 12 hours at 105°C. Samples >3 kg's have been riffle split 50:50 and excess discarded. All
		samples have been then pulverised in a LM5 pulveriser for 5 minutes to achieve 85% passing 75um. 1:50 grind checks have been performed to verify passing was achieved. A 300g split was taken at the bowl upon completion of the grind and sent to the next facility for assay. The remainder of the sample (now pulverised) was bagged and retained until further notice. For each submitted sample, the remaining sample (material) less the aliquot used for analysis has been retained, with the majority retained



	Section 1 Sampling T	echniques and Data
		and returned to the original calico bag and a nominal 300g portion split into a pulp packet for future reference.
Quality of assay data and laboratory tests	Quality control procedures adopted for all subsampling stages to maximise representivity of samples. Measures taken to ensure that the sampling is representative of the in situ material collected, including for instance results for field duplicate/second-half sampling. Whether sample sizes are appropriate to the grain size of the material being sampled. The nature, quality and appropriateness of the assaying and laboratory procedures used and whether the technique is considered partial or total. For geophysical tools, spectrometers, handheld XRF instruments, etc, the parameters used in determining the analysis including instrument make and model, reading times, calibrations factors applied and their derivation, etc. Nature of quality control procedures adopted (eg standards, blanks, duplicates, external laboratory checks) and whether acceptable levels of accuracy (ie lack of bias) and precision have been established.	Widgie Nickel has established QAQC procedures for all drilling and sampling programs including the use of commercial Certified Reference Material (CRM) as field and laboratory standards, field and laboratory duplicates and blanks. Base metal CRM samples have been inserted into the batches by the geologist, at a nominal rate of one for every 50 x 1 metre samples. Field duplicate samples have been taken in visibly mineralised zones, and a nominal rate of 1 in 30 samples. Samples of blank material have been submitted immediately after visibly mineralised zones at a nominal rate of 1 in 30 samples. Sample size is considered appropriate to the grain size of the material being sampled. Assaying was completed by a commercial registered laboratory with standards and duplicates reported in the sample batches. Individual samples have been assayed for a suite of 33 elements including nickel related analytes as per the laboratory's procedure for a 4-acid digestion followed by Optical Emission Spectral analysis. This is considered a partial technique. Internal sample quality control analysis was then conducted on each sample and on the batch by the laboratory. Results have been reported to Widgie Nickel in CSV, PDF and SIF formats. A detailed QAQC analysis is being carried out with all results to be assessed for repeatability and meeting expected values relevant to nickel and related elements. Any failures or discrepancies are followed up as required.
Verification of sampling and assaying	The verification of significant intersections by either independent or alternative company personnel. The use of twinned holes The verification of significant intersections by either independent or alternative company personnel. Discuss any adjustment to assay data	Assay results are provided by the laboratory to Widgie Nickel in CSV, PDF and SIF formats, and then validated and entered into the database managed by an external contractor. Backups of the database are stored both in and out of office. Assay, Sample ID and logging data are matched and validated using filters in the drill database. The data is further visually validated by Widgie Nickel geologists and database staff. Significant intersections are verified by senior Widgie Nickel geologists. There has been no validation and cross checking of laboratory performance at this stage. Twinned holes have not been used in this program. No adjustment of assay data has been undertaken.
Location of data points	Accuracy and quality of surveys used to locate drillholes (collar and down-hole surveys), trenches, mine workings and other locations used in Mineral Resource estimation.	A differential GPS (DGPS) has been used to determine the majority of drillhole collar locations, accurate to within 0.1 metres. A handheld GPS (accurate to within 5 metres) has been used to determine the



	Section 1 Sampling T	echniques and Data
	Specification of the grid system used	collar locations for the remainder of the drillholes, with these pending DGPS survey prior to Mineral Resource Estimation.
		MGA94_51S is the grid system used in this program.
		Downhole survey using Reflex Sprint IQ gyro survey equipment was conducted during the program by the drilling contractor.
		Downhole Gyro survey data have been converted from true north to MGA94 Zone51S and saved into the data base. The formulas used are:
		Grid Azimuth = True Azimuth + Grid Convergence.
		Grid Azimuth = Magnetic Azimuth + Magnetic Declination + Grid Convergence.
		The Magnetic Declination and Grid Convergence have been calculated with and accuracy to 1 decimal place using plugins in QGIS.
		Magnetic Declination = 0.8
		Grid Convergence = -0.7
	Quality and adequacy of topographic control	Topographic control is provided by collar surveys drilled in this campaign, and by either collar survey or historical topographic surveys for historical data. Topographic control is considered adequate.
Data spacing and distribution	Data spacing for reporting of Exploration Results	All RC drillholes have been sampled at 1 metre intervals down hole. Select sample compositing has been applied at a nominal 4 metre intervals determined by the geologist.
		All DD drillhole have been sampled at between 0.3 and 1.3 metres.
	Whether the data spacing and distribution is sufficient to establish the degree of geological and grade continuity appropriate for the Mineral Resource and Ore Reserve estimation procedure(s) and classifications applied.	Drillholes have been designed and completed to infill and extend known mineralisation, with a nominal drillhole spacing of recent and historical drilling of 25 to 50 metres. The drillhole spacing is considered sufficient to establish the degree of geological and grade continuity appropriate to estimate and report an Inferred Mineral Resource or better.
	Whether sample compositing has been applied	Compositing has been applied only as an interim measure to determine nickel grade anomalism, with follow up assay of individual samples undertaken where anomalism is detected.
Orientation of data in relation to geological structure	Whether the orientation of sampling achieves unbiased sampling of possible structures and the extent to which this is known, considering the deposit type.	At the Mt. Edwards region, nickel mineralisation is typically located on the favourable basal contact zone of ultramafic rock units overlaying metabasalt rock units. All drillholes have been planned at -60° dip, with varying azimuth angles used in order to orthogonally intercept the interpreted favourable geological contact zones.
	If the relationship between the drilling orientation and the orientation of key mineralised structures is considered to have introduced a sampling bias, this should be assessed and reported if material.	Geological information (including structural) from both historical geological mapping as well as current geological mapping have been used during the planning of these drillholes. Due to the steep orientation of the mineralised zones there will be some exaggeration of the width of intercepts.
Sample security	The measures taken to ensure sample security	All RC samples have been transported personally by Widgie Nickel and/or geological consultant staff to the Intertek-Genalysis Laboratory in Kalgoorlie, WA for submission. All DD samples have been transported to the Widgie Nickel warehouse in Carlisle, WA, with samples then transported to MinAnalytical Laboratory in Canning Vale, WA.

08 September 2022



Section 1 Sampling Techniques and Data				
		Sample security was not considered a significant risk to the project. No specific measures have been taken by Widgie Nickel to ensure sample security beyond the normal chain of custody for a sample submission.		
Audits or reviews	The results of any audits or reviews of sampling techniques and data.	A review of the exploration program was undertaken prior to the drill program by Widgie Nickel Geology management. Regular reviews and site visits have been made during the conduct of drill program. Staff and contract geologists have been based on site prior to, during and on completion of the drill and sample program to ensure proper quality control as per the modern mining industry standards.		

08 September 2022



Section 2 Reporting of Exploration Results

(Criteria listed in section 1, and where relevant, in sections 3 and 4, also apply to this section.)

Section 2 Reporting of Exploration Results				
Criteria	JORC Code Explanation	Commentary		
Mineral tenement and land tenure status	Type, reference name/number, location and ownership including agreements or material issues with third parties such as joint ventures, partnerships, overriding royalties, native title interests, historical sites, wilderness or national park and environmental settings. The security of the tenure held at the time of reporting along	The Gillett prospect is located on M15/94, which is held by Mincor Resources NL, with Widgie Nickel Ltd retaining nickel rights via its wholly-owned subsidiary, Mt Edwards Lithium Pty Ltd.		
	with any known impediments to obtaining a licence to operate in the area.			
Exploration done by other parties	Acknowledgment and appraisal of exploration by other parties.	Widgie Nickel have held an interest in M15/94 since July 2021, hence all prior work has been conducted by other parties.		
		The ground has a long history of exploration and mining and has been explored for nickel since the 1960s, initially by Western Mining Corporation. Numerous companies have taken varying interests in the project area since this time.		
		The most recent drilling undertaken at Gillett was completed by Neometals in 2019.		
		Historical exploration results and data quality have been considered during the planning stage of drill locations on M15/94 for this drilling program, and results of the program are being used to validate historic data.		
Geology	Deposit type, geological setting and style of mineralisation.	The geology at Gillett comprises steeply dipping and folded sequences of ultramafic rock, metabasalt rock units and intermittent meta-sedimentary units.		
		Contact zones between ultramafic rock and metabasalt are considered as favourable zones for nickel mineralisation.		
		The mineralisation is characterised as primary nickel within massive and disseminated sulphides, interpreted as being hosted within ultramafic lava flows and associated thermal erosion channels.		
Drillhole information	A summary of all information material to the understanding of the exploration results including a tabulation of the following information for all Material drillholes:	Forty-nine RC drillholes have been completed, including 45 pre-collars and four drillholes completed as RC. Fourteer DD tails have been completed on the RC pre-collars. RC pre-collars have been drilled to a depth of between 40 and		
	easting and northing of the drillhole collar	220 metres. DD tails vary between 80 and 320 metres.		
	elevation or RL (Reduced Level – elevation above sea level in metres) of the drillhole collar	All drillholes have been drilled at a nominal -60° dip at varying azimuth angles.		
	dip and azimuth of the hole down hole length and interception depth	Relevant drillhole information has been tabled in the repor including hole ID, drill type, drill collar location, elevation drilled depth, azimuth, dip and respective tenemen number.		
	hole length. If the exclusion of this information is justified on the basis that the information is not Material and this exclusion does not detract from the understanding of the report, the Competent Person should clearly explain why this is the case.	The drillhole have been tabulated within the accompanying report.		

08 September 2022



Section 2 Reporting of Exploration Results				
Data aggregation methods	In reporting Exploration Results, weighting averaging techniques, maximum and/or minimum grade truncations (eg cutting of high grades) and cut-off grades are usually Material and should be stated.	The significant intervals reported are an average nickel grade weighted by the interval length. Where the significant interval includes internal dilution, this is included in the weighted average grade.		
	Where aggregate intercepts incorporate short lengths of high grade results and longer lengths of low grade results, the procedure used for such aggregation should be stated and some typical examples of such aggregations should be shown in detail.	No top-cuts have been applied. No metal equivalents have been reported.		
	The assumptions used for any reporting of metal equivalent values should be clearly stated.			
Relationship between	These relationships are particularly important in the reporting of Exploration Results	Nickel mineralisation is hosted in the ultramafic rock unit close to the metabasalt contact zones.		
mineralisation widths and intercept lengths	If the geometry of the mineralisation with respect to the drillhole angle is known, its nature should be reported. If it is not known and only the down hole lengths are reported, there should be a clear statement to this effect (eg 'down hole length, true width not known').	All drilling is angled to best intercept the favourable contact zones between ultramafic rock and metabasalt rock units to best as possible test true widths of mineralisation.		
		Due to the \sim 60° orientation of the mineralised zones there will be minor exaggeration of the width of intercepts.		
Diagrams	Appropriate maps and sections (with scales) and tabulations of intercepts should be included for any significant discovery being reported These should include, but not be limited to a plan view of drillhole collar locations and appropriate sectional views.	A map of the current drilling program location and tenement relative to the total Mt Edwards project is shown in the report. Cross sections and long sections are shown for several of the drillholes completed.		
Balanced reporting	Where comprehensive reporting of all Exploration Results is not practicable, representative reporting of both low and high grades and/or widths should be practiced to avoid misleading reporting of Exploration Results.	All results have been reported.		
Other substantive exploration data	Other exploration data, if meaningful and material, should be reported including (but not limited to): geological observations; geophysical survey results; geochemical survey results; bulk samples – size and method of treatment; metallurgical test results; bulk density, groundwater, geotechnical and rock characteristics potential deleterious or contaminating substances.	No further exploration data has been collected at this stage.		
Further work	The nature and scale of planned further work (eg tests for lateral extensions or large scale step out drilling.	Detailed interpretation of the results will commence when all assays have been received and undergone thorough quality control checks. Upon completion of the drilling 50mm PVC casing has been inserted into some of the drillholes at both locations to enable downhole electromagnetic (DHEM) geophysical surveys to be conducted.		
	Diagrams clearly highlighting the areas of possible extensions, including the main geological interpretations and future drilling areas, provided this information is not commercially sensitive.			
		Further drilling is planned to test the potential lateral extents and infill areas for nickel mineralisation.		